FUSRAP MAYWOOD SUPERFUND SITE CALL BEFORE DIGGING IN THESE AREAS

(917) 790-8230 or (201) 321-1411

Figure Number and Name

1 - New Jersey Route 17

1 - Williams-TransCo Gas Pipeline

2 - W. Hunter Avenue

3 - Interstate 80

4 - Branca Court

5 - Redstone Lane

6 - Trudy Drive

7 - Hancock Street North

7 - Hancock Street/Brook Street

7 - Kennedy Drive

8 - Money Street

8 - Sidney Street

9 - Columbia Lane

10 - Garibaldi Ave

11 – U.S. Highway 46

12 - Industrial Road and Pump House

Area of Concern Begins (address)

At NJ Rt 17 at W. Central Avenue

At NJ Rt 17 at W. Central Avenue

At 100 W. Hunter Avenue

At I-80 and Long Valley Road

All of Branca Court

At 19 Redstone Lane

At 58 Trudy Drive

At Redstone Park

At 99 Garibaldi Ave.

Intersection of Kennedy and Brook

At Mitchell Street

Intersection of Sidney and Money

At Brook Street

At Brook Street

All of U.S. Highway 46

Hancock Street

Area of Concern Ends (address)

At NJ Rt 17 at 99 Essex Street

At NJ Rt 17 at 99 Essex Street

At 60 W. Hunter Avenue

At I-80 and 178 Essex Street

All of Branca Court

At 7 Redstone Lane

At 70 Trudy Drive

At Industrial Road

At Kennedy Park

Intersection of Kennedy and Brook

At Sidney Street

Intersection of Sidney and Money

At 112 Columbia Lane

At 99 Garibaldi Ave.

All of U.S. Highway 46

65A Industrial Road



Figure 1- New Jersey Route 17 and Williams-TransCo Natural Gas Pipeline



Figure 2 - W. Hunter Avenue



Figure 3 - Interstate 80



Figure 4 - Branca Court

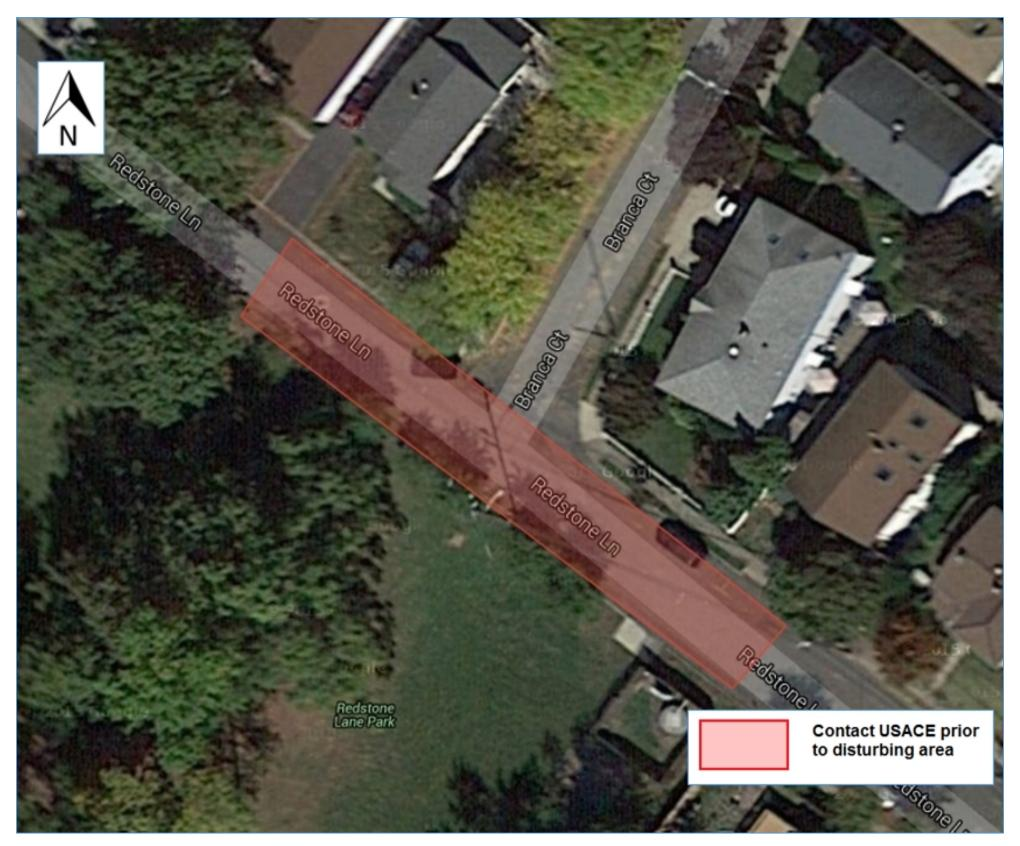


Figure 5 - Redstone Lane




Figure 6 - Trudy Drive



Figure 7 - Hancock Street North, Hancock Street/Brook Street, and Intersection of Kennedy and Brook



Figure 8 - Money Street and Intersection of Sidney and Money

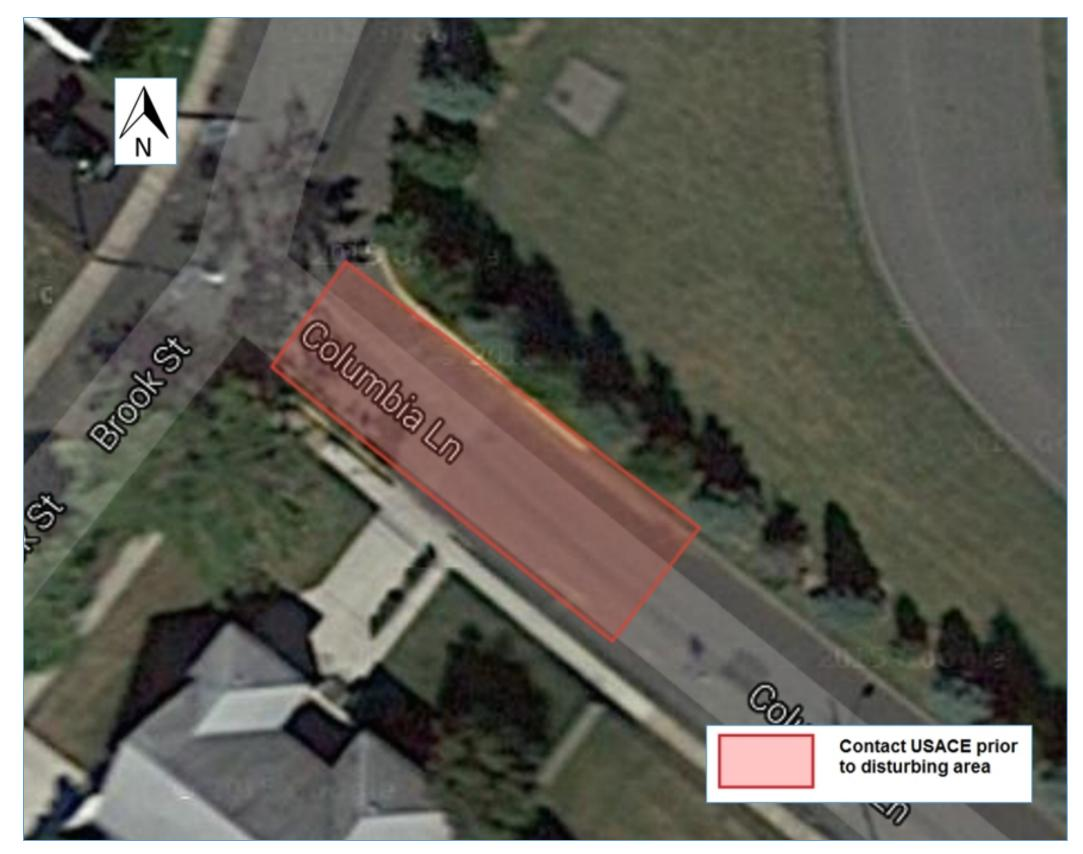


Figure 9 - Columbia Lane



Figure 10 - Garibaldi Ave.




Figure 11 – U.S. Highway 46




Figure 12 - Industrial Road and Pump House